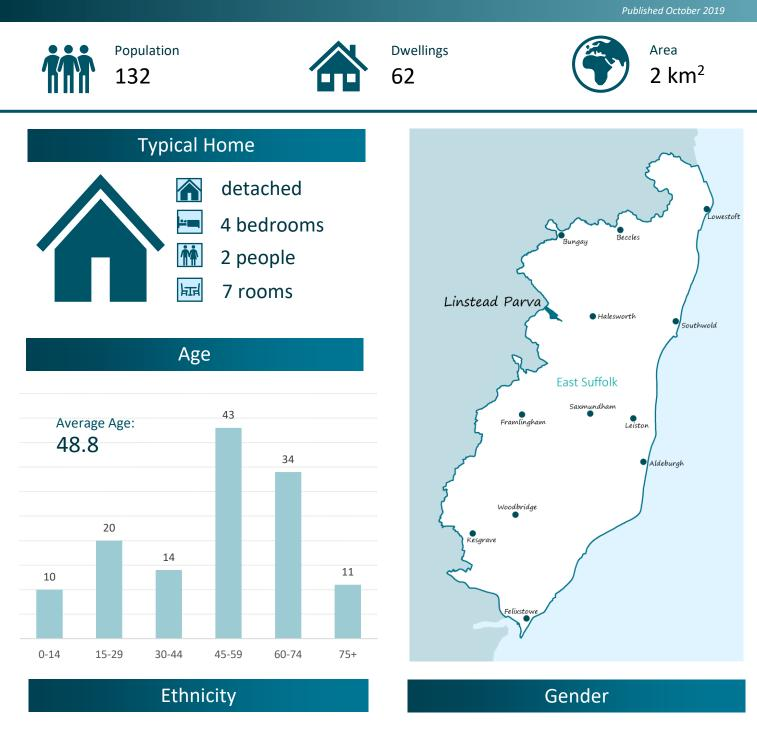
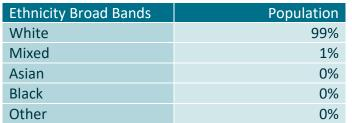
# Village profile Linstead Parva



65

Males



EASTSUFFOLK

67

Females

# **Linstead Parva**

# Households

#### House types and new homes

<b>A</b> -	Detached	49
	Semi-detached	10
	Terraced	2
	Flats	1

Total number of new homes 2008/09 to 2018/19

#### Tenure

1

Tenure	Amount
Owned: outright	24
Owned: with mortgage or loan	17
Shared Ownership	0
Social rented: from council	0
Social rented: other	3
Private rented: from landlord	7
or letting agency	
Private rented: other	3
Living rent free	4

## People per household

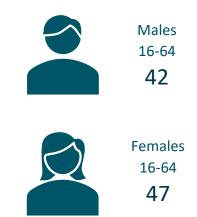
People per household	Households
One person	13
Two people	29
Three people	4
Four people	11
Five people	1
Six people	0
Seven people	0
Eight or more people	0

# Employment

## Socio-economic Classification

Socio-economic Classification	Residents
Lower managerial, administrative	30
and professional occupations	
Small employers and own	24
account workers	
Semi-routine occupations	18
Higher managerial and	8
professional occupations	
Routine occupations	6
Intermediate occupations	10
Occupations status not classified	4
Lower supervisory and technical	5
Never worked or are long-term unemployed	0

## Working Age population



## Distance travelled for work

Distance travelled for work	Residents
Less than 10km	17
10km to less than 30km	15
30km and over	9
Other	12
Working from home	33



# Linstead Parva

## Dependent children



16 families with dependent children

## Occupancy of bedrooms

Number of bedrooms	Households
2+ bedrooms more than	67%
required	
1 bedroom more than required	16%
Have the number of bedrooms	17%
required	
1 bedroom fewer than required	0%
2+ bedrooms fewer than	0%
required	

#### Education

#### Highest qualification level

Highest Qualification Level	Residents
Level 1	17
Level 2	19
Apprenticeship	4
Level 3	9
Level 4+	37
No qualifications	25

#### Sources

Data sourced from Suffolk Observatory (Census 2011) except East Suffolk Council - area, new homes.

Please note - data from the 2011 Census was produced by the Office for National Statistics using a 'best-fit' method. Consequently, the data does not necessarily map exactly to parish boundaries. Figures may not tally due to rounding.

This village profile contains a selection of data available for Parish and Towns in the District as of October 2019. Whilst every effort is made to ensure the accuracy of data it cannot be guaranteed free of errors.

#### Health

## General health

Health	Residents
Very good health	58
Good health	50
Fair health	19
Bad health	5
Very bad health	0

#### Long-term health problem or disability

Day-to-day activity limited	Residents
Not Limited	106
Limited a little	15
Limited a lot	11

Transport		
	120	Cars
	1.93	Cars per dwelling
	Includes vans hi	it excludes motorcycles or scooters

Includes vans but excludes motorcycles or scooters

Cars	Dwellings
No cars	2
1 car	18
2 cars	23
3 cars	9
4+ cars	6

#### East Suffolk Neighbourhood Planning

www.eastsuffolk.gov.uk/neighbourhoodplanning

#### **Census data**

www.suffolkobservatory.info | www.nomisweb.co.uk

#### East Suffolk Open Data

http://data-eastsuffolk.opendata.arcgis.com



Town and village profiles

#### **Linstead Parva** Little Little Self Use Farm Chediston Roo 27 5 5 Leggatt Christma Town Farm 0 Red House Farm Lane Cot ges Chediston 0 Elms F irm F Mountpleasant Farm Grove Farm Cottage 2 27 Collipy's Green Grove Farm -Wood Farm Linstead Green Linstead Parva Linstead Parva Brook Farm Hill Farm

Vicarage Farm Mill House tkin Farm D Bardwell ttage Walnut Tree Farm 8-Abbey Farm Valley Farm - [ Linstead Magna Redroof Newall Hall Farm • Cookley 0 Green Farm Hu lle Hall 53 00 Bush Hill Farm Lower Hall Farm Corner Farm Church Farm Cottage Cookley Co Linstead Hall Huntingfield Linstead Farm Lane 25 P Yewtree Mary Cottage Cookley



>