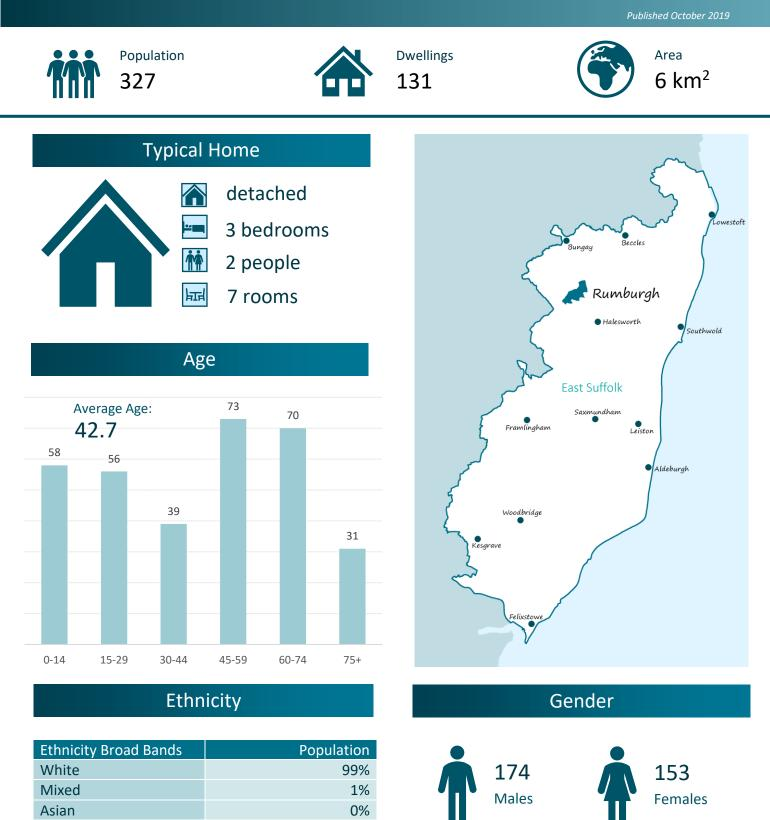
Village profile **Rumburgh**



0%

0%



Black

Other

Rumburgh

Households

House types and new homes

Detached	90
Semi-detached	35
Terraced	4
Flats	2

Total number of new homes 2008/09 to 2018/19

Tenure

3

Tenure	Amount
Owned: outright	62
Owned: with mortgage or loan	42
Shared Ownership	1
Social rented: from council	4
Social rented: other	5
Private rented: from landlord	10
or letting agency	
Private rented: other	1
Living rent free	0

People per household

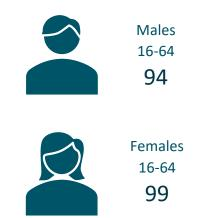
People per household	Households
One person	28
Two people	48
Three people	17
Four people	15
Five people	14
Six people	2
Seven people	1
Eight or more people	0

Employment

Socio-economic Classification

Socio-economic Classification	Residents
Lower managerial, administrative	55
and professional occupations	
Small employers and own	44
account workers	
Semi-routine occupations	23
Higher managerial and	26
professional occupations	
Routine occupations	25
Intermediate occupations	26
Occupations status not classified	20
Lower supervisory and technical	9
Never worked or are long-term unemployed	2

Working Age population



Distance travelled for work

Distance travelled for work	Residents
Less than 10km	47
10km to less than 30km	49
30km and over	17
Other	15
Working from home	38



Dependent children



82 families with dependent children

Occupancy of bedrooms

Number of bedrooms	Households
2+ bedrooms more than	54%
required	
1 bedroom more than required	30%
Have the number of bedrooms	15%
required	
1 bedroom fewer than required	1%
2+ bedrooms fewer than	0%
required	

Education

Highest qualification level

Highest Qualification Level	Residents
Level 1	30
Level 2	49
Apprenticeship	8
Level 3	38
Level 4+	70
No qualifications	61

Sources

Data sourced from Suffolk Observatory (Census 2011) except East Suffolk Council - area, new homes.

Please note - data from the 2011 Census was produced by the Office for National Statistics using a 'best-fit' method. Consequently, the data does not necessarily map exactly to parish boundaries. Figures may not tally due to rounding.

This village profile contains a selection of data available for Parish and Towns in the District as of October 2019. Whilst every effort is made to ensure the accuracy of data it cannot be guaranteed free of errors.

Health

General health

Health	Residents
Very good health	167
Good health	105
Fair health	43
Bad health	11
Very bad health	1

Long-term health problem or disability

Day-to-day activity limited	Residents
Not Limited	268
Limited a little	41
Limited a lot	18

Transport		
	235	Cars
	1.79	Cars per dwelling

Includes vans but excludes motorcycles or scooters

Cars	Dwellings
No cars	6
1 car	42
2 cars	50
3 cars	18
4+ cars	9

East Suffolk Neighbourhood Planning

www.eastsuffolk.gov.uk/neighbourhoodplanning

Census data

www.suffolkobservatory.info | www.nomisweb.co.uk

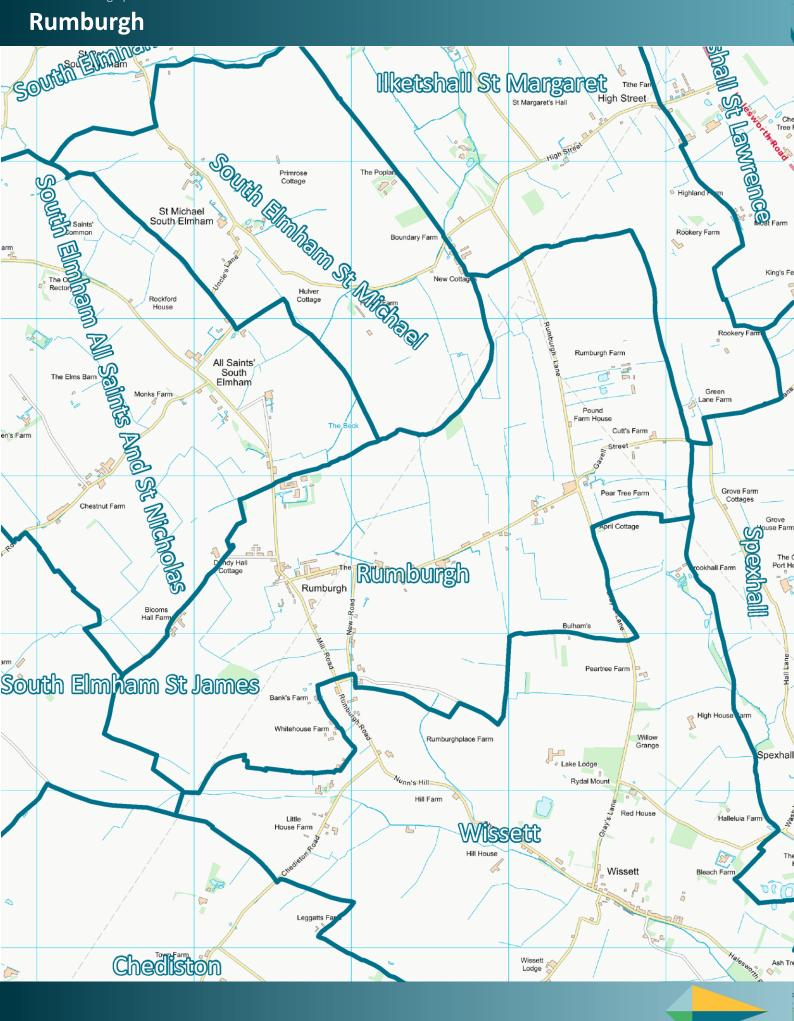
East Suffolk Open Data

http://data-eastsuffolk.opendata.arcgis.com



Town and village profiles

Rumburgh



EASTSUFFOLK COUNCIL

Contains OS data © Crown copyright and database right 2019