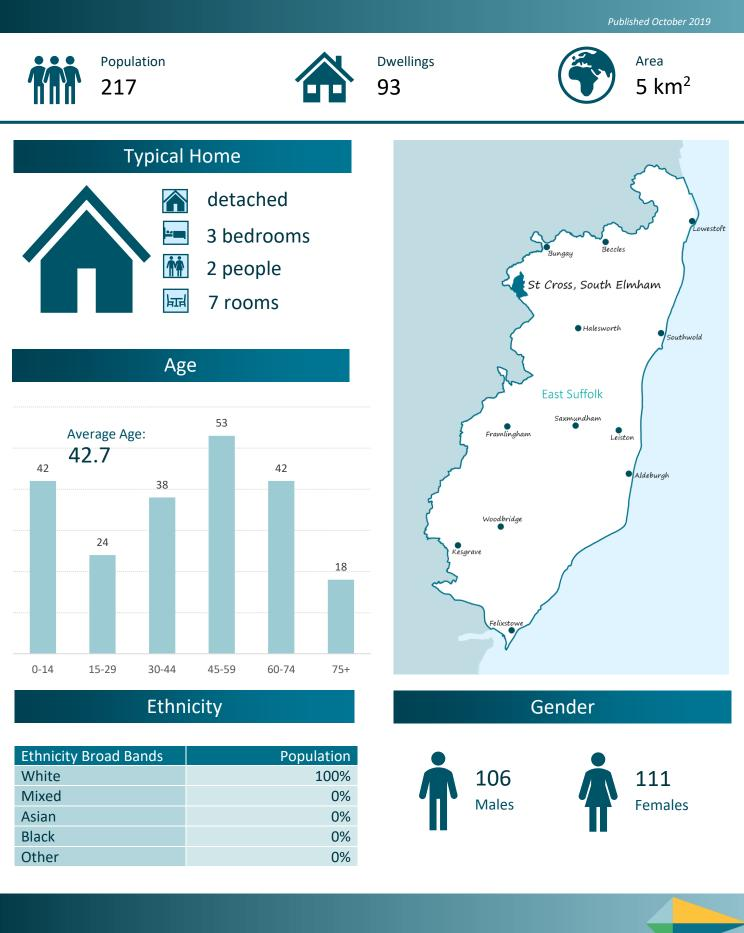
Village profile

St. Cross, South Elmham



EASTSUFFOLK

St. Cross, South Elmham

Households

House types and new homes

Detached	55
Semi-detached	34
Terraced	3
Flats	0

Total number of new homes 2008/09 to 2018/19

Tenure

0

Tenure	Amount
Owned: outright	45
Owned: with mortgage or loan	29
Shared Ownership	0
Social rented: from council	4
Social rented: other	0
Private rented: from landlord	9
or letting agency	
Private rented: other	0
Living rent free	1

People per household

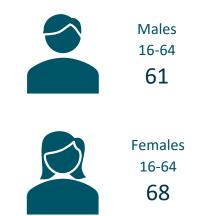
People per household	Households
One person	20
Two people	34
Three people	14
Four people	15
Five people	3
Six people	2
Seven people	0
Eight or more people	0

Employment

Socio-economic Classification

Socio-economic Classification	Residents
Lower managerial, administrative	37
and professional occupations	
Small employers and own	30
account workers	
Semi-routine occupations	19
Higher managerial and	17
professional occupations	
Routine occupations	13
Intermediate occupations	20
Occupations status not classified	4
Lower supervisory and technical	11
Never worked or are long-term unemployed	0

Working Age population



Distance travelled for work

Distance travelled for work	Residents
Less than 10km	26
10km to less than 30km	36
30km and over	16
Other	10
Working from home	22



Dependent children



50 families with dependent children

Occupancy of bedrooms

Number of bedrooms	Households
2+ bedrooms more than	63%
required	
1 bedroom more than required	25%
Have the number of bedrooms	11%
required	
1 bedroom fewer than required	1%
2+ bedrooms fewer than	0%
required	

Education

Highest qualification level

Highest Qualification Level	Residents
Level 1	26
Level 2	22
Apprenticeship	7
Level 3	19
Level 4+	58
No qualifications	34

Sources

Data sourced from Suffolk Observatory (Census 2011) except East Suffolk Council - area, new homes.

Please note - data from the 2011 Census was produced by the Office for National Statistics using a 'best-fit' method. Consequently, the data does not necessarily map exactly to parish boundaries. Figures may not tally due to rounding.

This village profile contains a selection of data available for Parish and Towns in the District as of October 2019. Whilst every effort is made to ensure the accuracy of data it cannot be guaranteed free of errors.

Health

General health

Health	Residents
Very good health	108
Good health	72
Fair health	36
Bad health	0
Very bad health	1

Long-term health problem or disability

Day-to-day activity limited	Residents
Not Limited	186
Limited a little	21
Limited a lot	10

Transport		
	160	Cars
	1.72	Cars per dwelling

Includes vans but excludes motorcycles or scooters

Cars	Dwellings
No cars	3
1 car	32
2 cars	34
3 cars	16
4+ cars	3

East Suffolk Neighbourhood Planning

www.eastsuffolk.gov.uk/neighbourhoodplanning

Census data

www.suffolkobservatory.info | www.nomisweb.co.uk

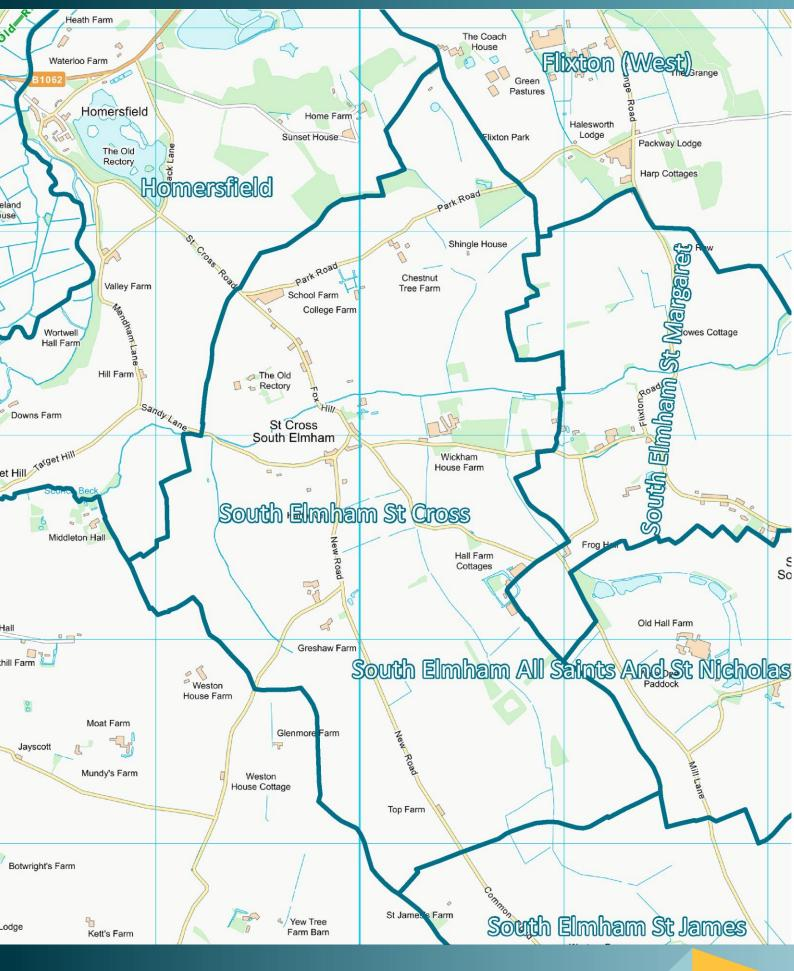
East Suffolk Open Data

http://data-eastsuffolk.opendata.arcgis.com



Town and village profiles

St. Cross, South Elmham



EASTSUFFOLK