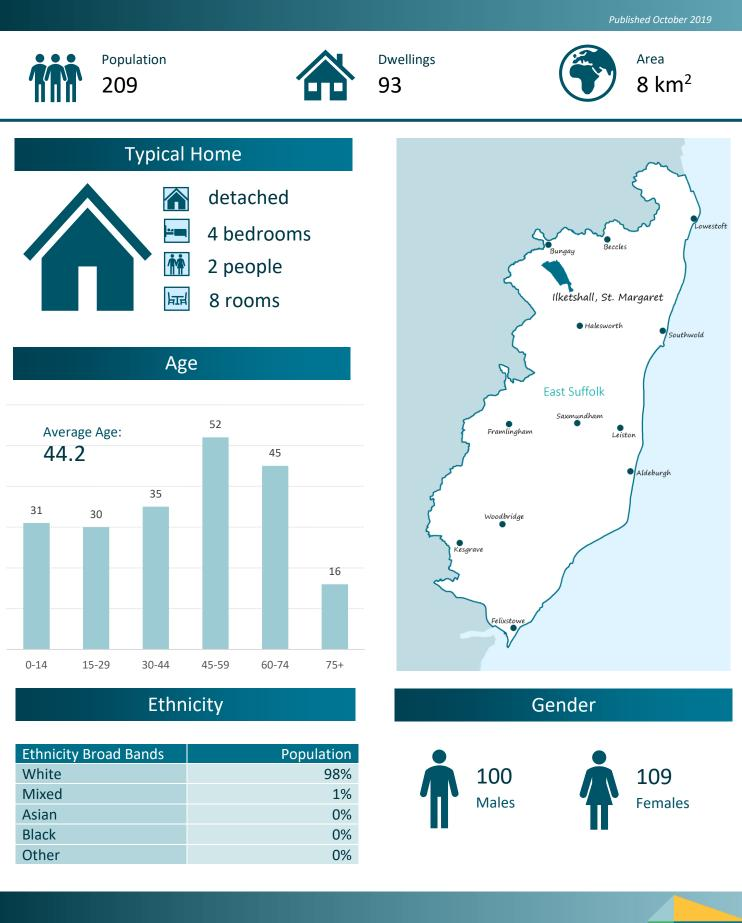
Village profile St. Margaret, Ilketshall



EASTSUFFOLK

St. Margaret, Ilketshall

Households

House types and new homes

Detached	69
Semi-detached	20
Terraced	2
Flats	2

Total number of new homes 2008/09 to 2018/19

Tenure

3

Tenure	Amount
Owned: outright	50
Owned: with mortgage or loan	25
Shared Ownership	1
Social rented: from council	1
Social rented: other	0
Private rented: from landlord	8
or letting agency	
Private rented: other	0
Living rent free	3

People per household

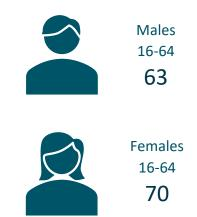
People per household	Households
One person	21
Two people	39
Three people	12
Four people	10
Five people	3
Six people	2
Seven people	1
Eight or more people	0

Employment

Socio-economic Classification

Socio-economic Classification	Residents
Lower managerial, administrative	38
and professional occupations	
Small employers and own	28
account workers	
Semi-routine occupations	16
Higher managerial and	27
professional occupations	
Routine occupations	7
Intermediate occupations	17
Occupations status not classified	9
Lower supervisory and technical	11
Never worked or are long-term unemployed	3

Working Age population



Distance travelled for work

Distance travelled for work	Residents
Less than 10km	37
10km to less than 30km	31
30km and over	9
Other	13
Working from home	26



Dependent children



40 families with dependent children

Occupancy of bedrooms

Number of bedrooms	Households
2+ bedrooms more than	70%
required	
1 bedroom more than required	22%
Have the number of bedrooms	8%
required	
1 bedroom fewer than required	0%
2+ bedrooms fewer than	0%
required	

Education

Highest qualification level

Highest Qualification Level	Residents
Level 1	11
Level 2	29
Apprenticeship	6
Level 3	23
Level 4+	67
No qualifications	35

Sources

Data sourced from Suffolk Observatory (Census 2011) except East Suffolk Council - area, new homes.

Please note - data from the 2011 Census was produced by the Office for National Statistics using a 'best-fit' method. Consequently, the data does not necessarily map exactly to parish boundaries. Figures may not tally due to rounding.

This village profile contains a selection of data available for Parish and Towns in the District as of October 2019. Whilst every effort is made to ensure the accuracy of data it cannot be guaranteed free of errors.

Health

General health

Health	Residents
Very good health	106
Good health	76
Fair health	18
Bad health	7
Very bad health	2

Long-term health problem or disability

Day-to-day activity limited	Residents
Not Limited	179
Limited a little	18
Limited a lot	12

Transport		
	159	Cars
	1.71	Cars per dwelling

Includes vans but excludes motorcycles or scooters

Cars	Dwellings
No cars	8
1 car	24
2 cars	36
3 cars	17
4+ cars	3

East Suffolk Neighbourhood Planning

www.eastsuffolk.gov.uk/neighbourhoodplanning

Census data

www.suffolkobservatory.info | www.nomisweb.co.uk

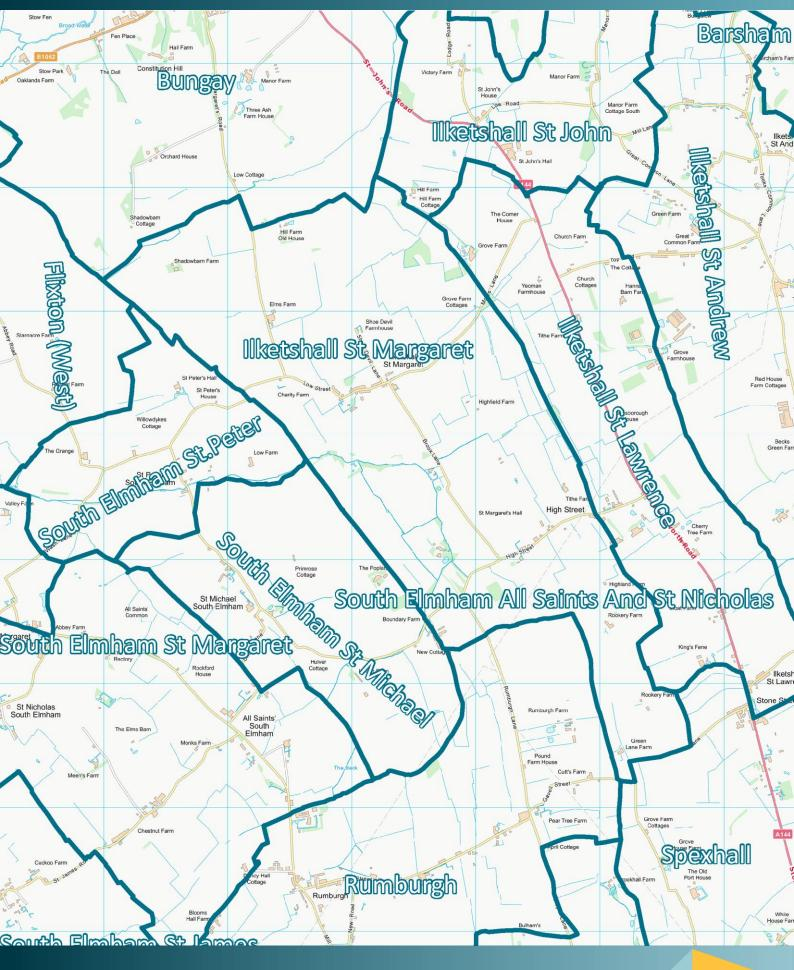
East Suffolk Open Data

http://data-eastsuffolk.opendata.arcgis.com



Town and village profiles

St. Margaret, Ilketshall



EASTSUFFOLK

Contains OS data © Crown copyright and database right 2019