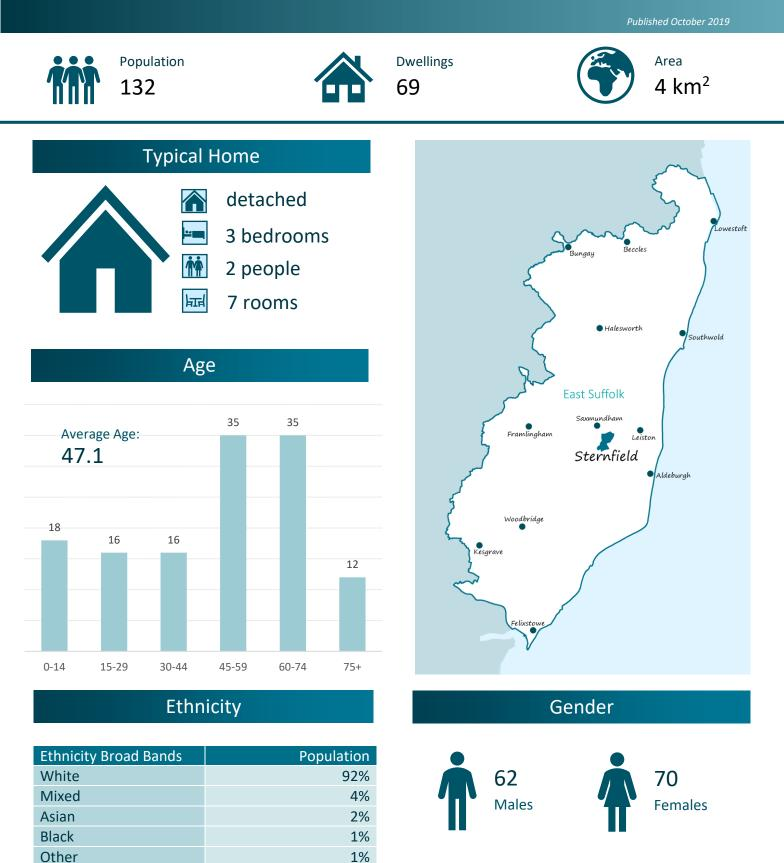
# Village profile Sternfield





# Sternfield

## Households

#### House types and new homes

<b>.</b>	Detached	43
	Semi-detached	25
	Terraced	0
	Flats	1

Total number of new homes 2008/09 to 2018/19

#### Tenure

3

Tenure	Amount
Owned: outright	28
Owned: with mortgage or loan	18
Shared Ownership	0
Social rented: from council	0
Social rented: other	1
Private rented: from landlord	7
or letting agency	
Private rented: other	0
Living rent free	1

### People per household

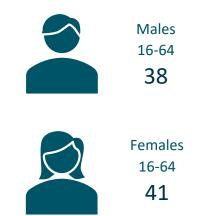
People per household	Households
One person	11
Two people	25
Three people	8
Four people	10
Five people	0
Six people	0
Seven people	1
Eight or more people	0

## Employment

#### Socio-economic Classification

Socio-economic Classification	Residents
Lower managerial, administrative	26
and professional occupations	
Small employers and own	15
account workers	
Semi-routine occupations	13
Higher managerial and	17
professional occupations	
Routine occupations	7
Intermediate occupations	13
Occupations status not classified	6
Lower supervisory and technical	2
Never worked or are long-term unemployed	1

#### Working Age population



#### Distance travelled for work

Distance travelled for work	Residents
Less than 10km	16
10km to less than 30km	15
30km and over	8
Other	10
Working from home	15



# Sternfield

#### Dependent children



24 families with dependent children

#### Occupancy of bedrooms

Number of bedrooms	Households
2+ bedrooms more than	51%
required	
1 bedroom more than required	29%
Have the number of bedrooms	15%
required	
1 bedroom fewer than required	5%
2+ bedrooms fewer than	0%
required	

#### Education

#### Highest qualification level

Highest Qualification Level	Residents
Level 1	13
Level 2	17
Apprenticeship	4
Level 3	18
Level 4+	39
No qualifications	19

#### Sources

Data sourced from Suffolk Observatory (Census 2011) except East Suffolk Council - area, new homes.

Please note - data from the 2011 Census was produced by the Office for National Statistics using a 'best-fit' method. Consequently, the data does not necessarily map exactly to parish boundaries. Figures may not tally due to rounding.

This village profile contains a selection of data available for Parish and Towns in the District as of October 2019. Whilst every effort is made to ensure the accuracy of data it cannot be guaranteed free of errors.

#### Health

#### General health

Health	Residents
Very good health	65
Good health	39
Fair health	20
Bad health	7
Very bad health	1

#### Long-term health problem or disability

Day-to-day activity limited	Residents
Not Limited	98
Limited a little	20
Limited a lot	14

Transport		
	108	Cars
	1.57	Cars per dwelling
		a second second second second second second second

Includes vans but excludes motorcycles or scooters

Cars	Dwellings
No cars	3
1 car	23
2 cars	16
3 cars	4
4+ cars	9

#### East Suffolk Neighbourhood Planning

www.eastsuffolk.gov.uk/neighbourhoodplanning

#### Census data

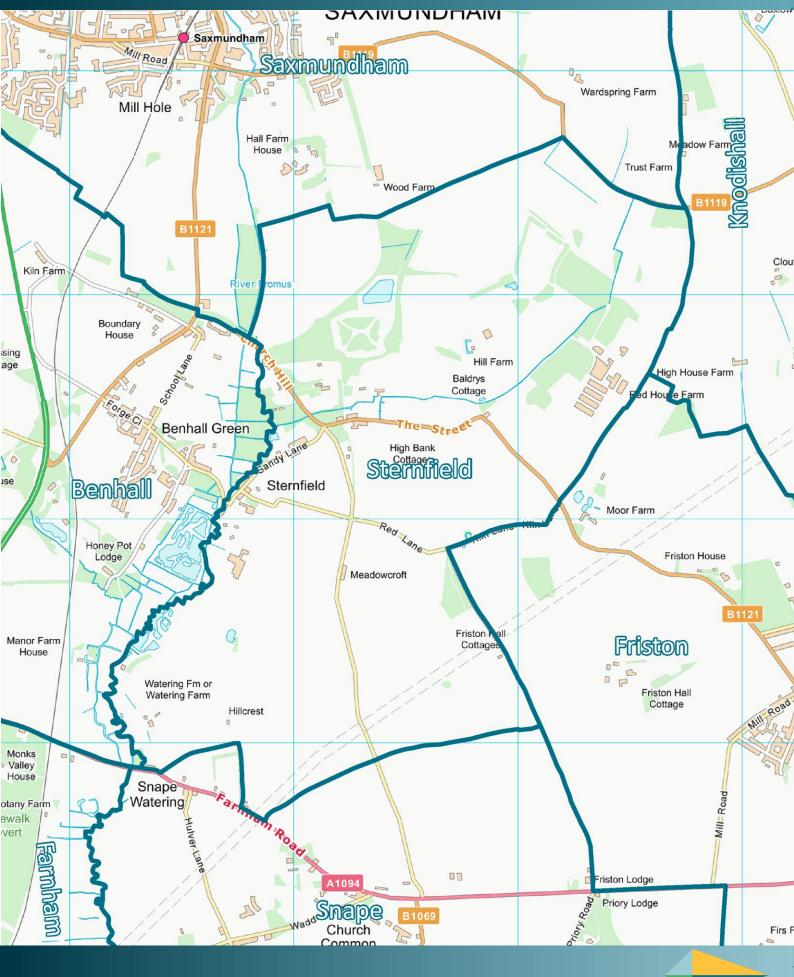
www.suffolkobservatory.info | www.nomisweb.co.uk

#### East Suffolk Open Data

http://data-eastsuffolk.opendata.arcgis.com



## Sternfield



EASTSUFFOLK