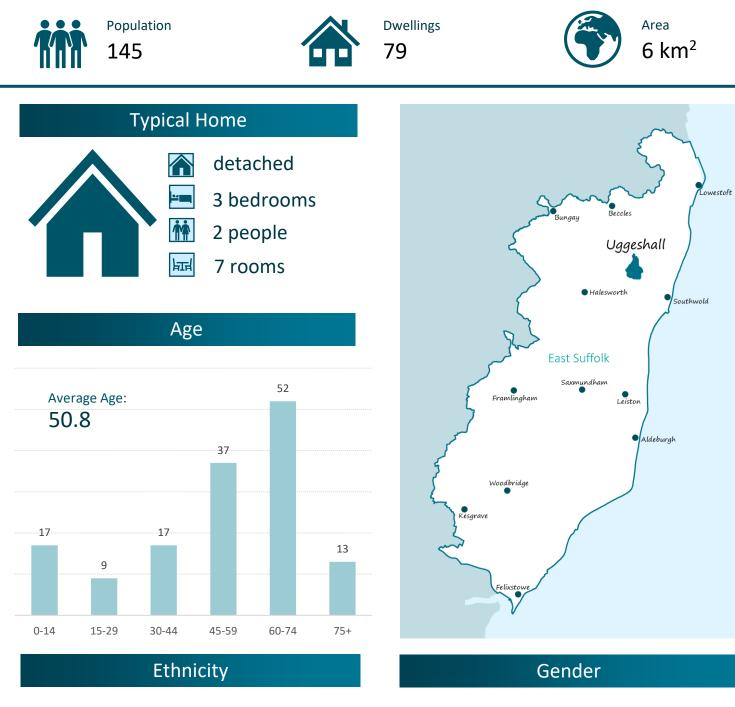
## Village profile

# Uggeshall

Published October 2019



Ethnicity Broad Bands	Population
White	98%
Mixed	1%
Asian	1%
Black	0%
Other	0%

72 Males 73 Females



## Uggeshall

#### Households

#### House types and new homes

Detached	53
Semi-detached	19
Terraced	7
Flats	0

Total number of new homes 2008/09 to 2018/19

#### Tenure

5

Tenure	Amount
Owned: outright	47
Owned: with mortgage or loan	16
Shared Ownership	1
Social rented: from council	1
Social rented: other	0
Private rented: from landlord	3
or letting agency	
Private rented: other	0
Living rent free	0

#### People per household

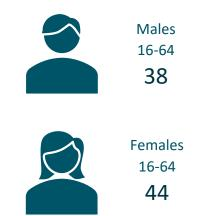
People per household	Households
One person	18
Two people	34
Three people	6
Four people	9
Five people	1
Six people	0
Seven people	0
Eight or more people	0

#### Employment

#### Socio-economic Classification

Socio-economic Classification	Residents
Lower managerial, administrative	22
and professional occupations	
Small employers and own	25
account workers	
Semi-routine occupations	15
Higher managerial and	19
professional occupations	
Routine occupations	5
Intermediate occupations	18
Occupations status not classified	2
Lower supervisory and technical	7
Never worked or are long-term unemployed	1

#### Working Age population



#### Distance travelled for work

Distance travelled for work	Residents
Less than 10km	20
10km to less than 30km	17
30km and over	7
Other	7
Working from home	24



#### Dependent children



19 families with dependent children

#### Occupancy of bedrooms

Number of bedrooms	Households
2+ bedrooms more than	60%
required	
1 bedroom more than required	34%
Have the number of bedrooms	6%
required	
1 bedroom fewer than required	0%
2+ bedrooms fewer than	0%
required	

#### Education

#### Highest qualification level

Highest Qualification Level	Residents
Level 1	15
Level 2	21
Apprenticeship	4
Level 3	21
Level 4+	43
No qualifications	22

#### Sources

Data sourced from Suffolk Observatory (Census 2011) except East Suffolk Council - area, new homes.

Please note - data from the 2011 Census was produced by the Office for National Statistics using a 'best-fit' method. Consequently, the data does not necessarily map exactly to parish boundaries. Figures may not tally due to rounding.

This village profile contains a selection of data available for Parish and Towns in the District as of October 2019. Whilst every effort is made to ensure the accuracy of data it cannot be guaranteed free of errors.

#### Health

#### General health

Health	Residents
Very good health	64
Good health	60
Fair health	13
Bad health	5
Very bad health	3

#### Long-term health problem or disability

Day-to-day activity limited	Residents
Not Limited	117
Limited a little	19
Limited a lot	9

Transport		
	121	Cars
	1.53	Cars per dwelling
	Includes vans but excludes motorcycles or scooters	

Cars	Dwellings
No cars	4
1 car	24
2 cars	28
3 cars	9
4+ cars	3

#### East Suffolk Neighbourhood Planning

www.eastsuffolk.gov.uk/neighbourhoodplanning

#### Census data

www.suffolkobservatory.info | www.nomisweb.co.uk

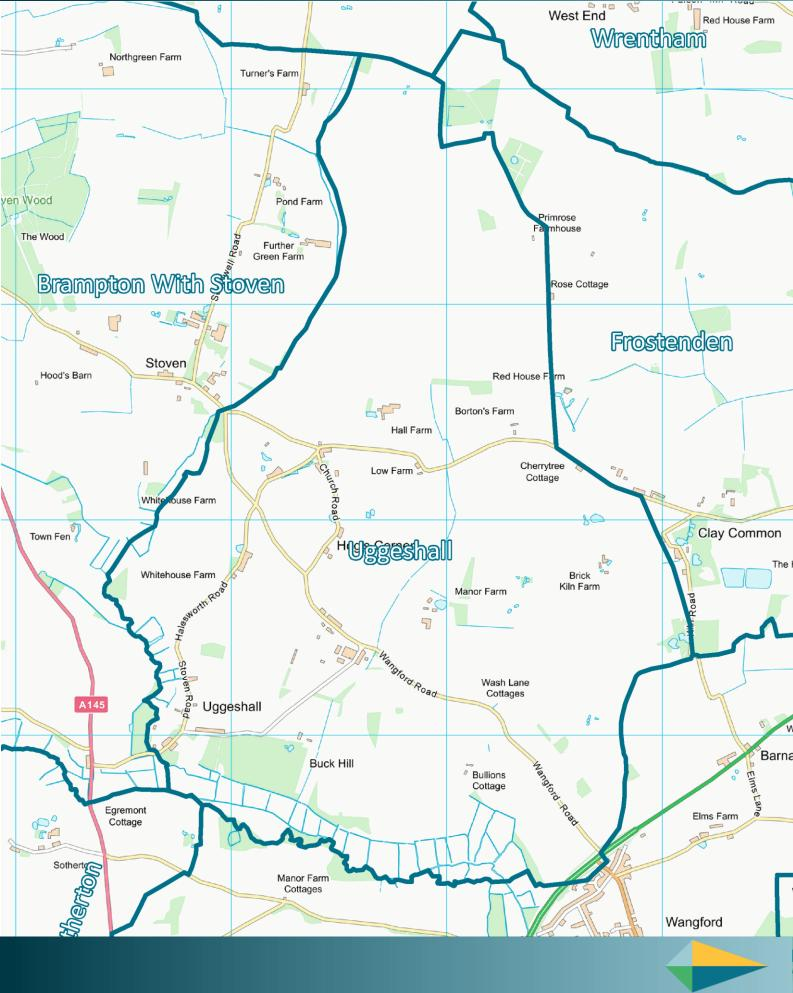
#### East Suffolk Open Data

http://data-eastsuffolk.opendata.arcgis.com



Town and village profiles

### Uggeshall



EASTSUFFOLK

Contains OS data  $\ensuremath{\mathbb{C}}$  Crown copyright and database right 2019