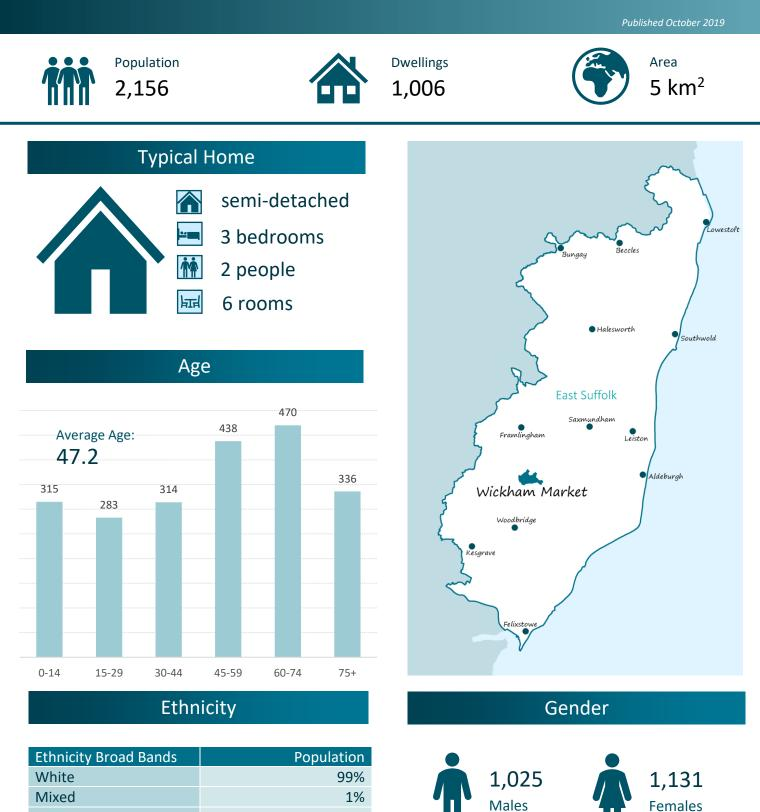
Village profile Wickham Market



0%

0%

0%



Asian

Black

Other

Households

House types and new homes

Detached	290
Semi-detached	444
Terraced	192
Flats	80

132

Total number of new homes 2008/09 to 2018/19

Tenure

Tenure	Amount
Owned: outright	407
Owned: with mortgage or loan	213
Shared Ownership	6
Social rented: from council	13
Social rented: other	220
Private rented: from landlord	80
or letting agency	
Private rented: other	6
Living rent free	14

People per household

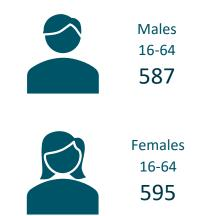
People per household	Households
One person	310
Two people	381
Three people	105
Four people	102
Five people	44
Six people	14
Seven people	3
Eight or more people	0

Employment

Socio-economic Classification

Socio-economic Classification	Residents
Lower managerial, administrative	290
and professional occupations	
Small employers and own	146
account workers	
Semi-routine occupations	283
Higher managerial and	133
professional occupations	
Routine occupations	184
Intermediate occupations	190
Occupations status not classified	84
Lower supervisory and technical	122
Never worked or are long-term unemployed	28

Working Age population



Distance travelled for work

Distance travelled for work	Residents
Less than 10km	350
10km to less than 30km	292
30km and over	95
Other	66
Working from home	115



Wickham Market

Dependent children



410 families with dependent children

Occupancy of bedrooms

Number of bedrooms	Households
2+ bedrooms more than	43%
required	
1 bedroom more than required	35%
Have the number of bedrooms	19%
required	
1 bedroom fewer than required	3%
2+ bedrooms fewer than	0%
required	

Education

Highest qualification level

Highest Qualification Level	Residents
Level 1	213
Level 2	265
Apprenticeship	68
Level 3	177
Level 4+	413
No qualifications	588

Sources

Data sourced from Suffolk Observatory (Census 2011) except East Suffolk Council - area, new homes.

Please note - data from the 2011 Census was produced by the Office for National Statistics using a 'best-fit' method. Consequently, the data does not necessarily map exactly to parish boundaries. Figures may not tally due to rounding.

This village profile contains a selection of data available for Parish and Towns in the District as of October 2019. Whilst every effort is made to ensure the accuracy of data it cannot be guaranteed free of errors.

Health

General health

Health	Residents
Very good health	873
Good health	778
Fair health	388
Bad health	92
Very bad health	25

Long-term health problem or disability

Day-to-day activity limited	Residents
Not Limited	1,667
Limited a little	285
Limited a lot	204

Transport		
	1247	Cars
	1.24	Cars per dwelling
Includes vans but excludes motorcycles or scoo		t excludes motorcycles or scooters

Cars	Dwellings
No cars	190
1 car	403
2 cars	285
3 cars	61
4+ cars	20

East Suffolk Neighbourhood Planning

www.eastsuffolk.gov.uk/neighbourhoodplanning

Census data

www.suffolkobservatory.info | www.nomisweb.co.uk

East Suffolk Open Data

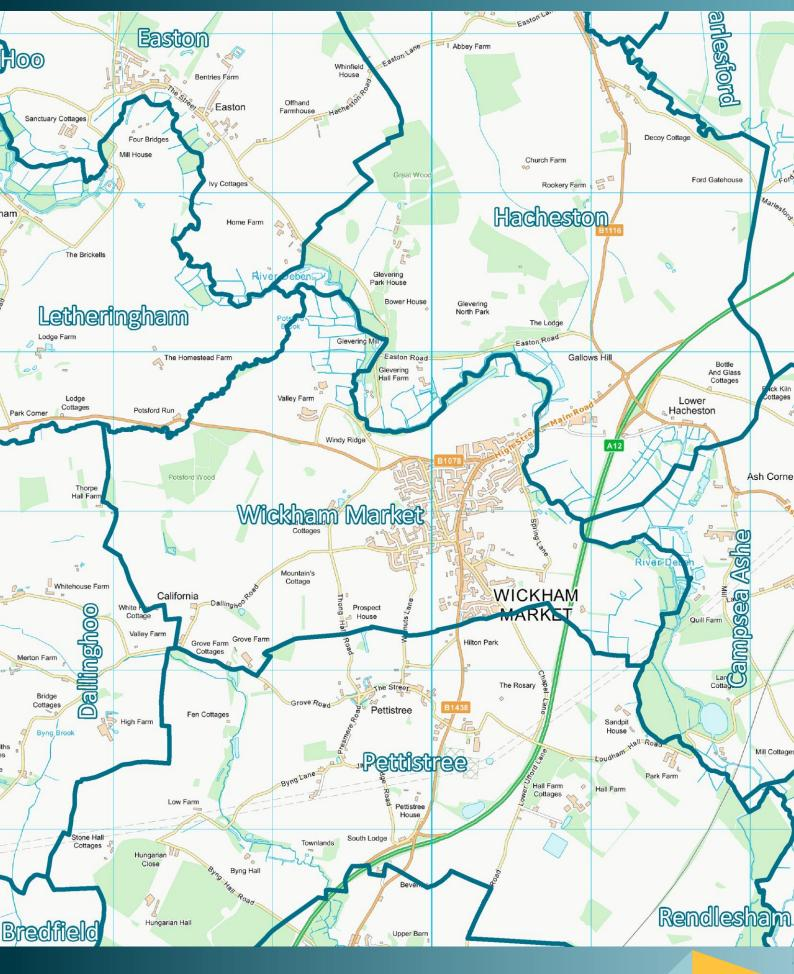
http://data-eastsuffolk.opendata.arcgis.com





Town and village profiles

Wickham Market



EASTSUFFOLK

